

SEASTAR: the EE11 mission to observe small-scale ocean surface dynamics and vertical ocean processes in coastal, shelf and polar seas

Prof Christine Gommenginger National Oceanography Centre

& the international SEASTAR team





Making Sense of Changing Seas


Outline

• The EE11 SEASTAR mission

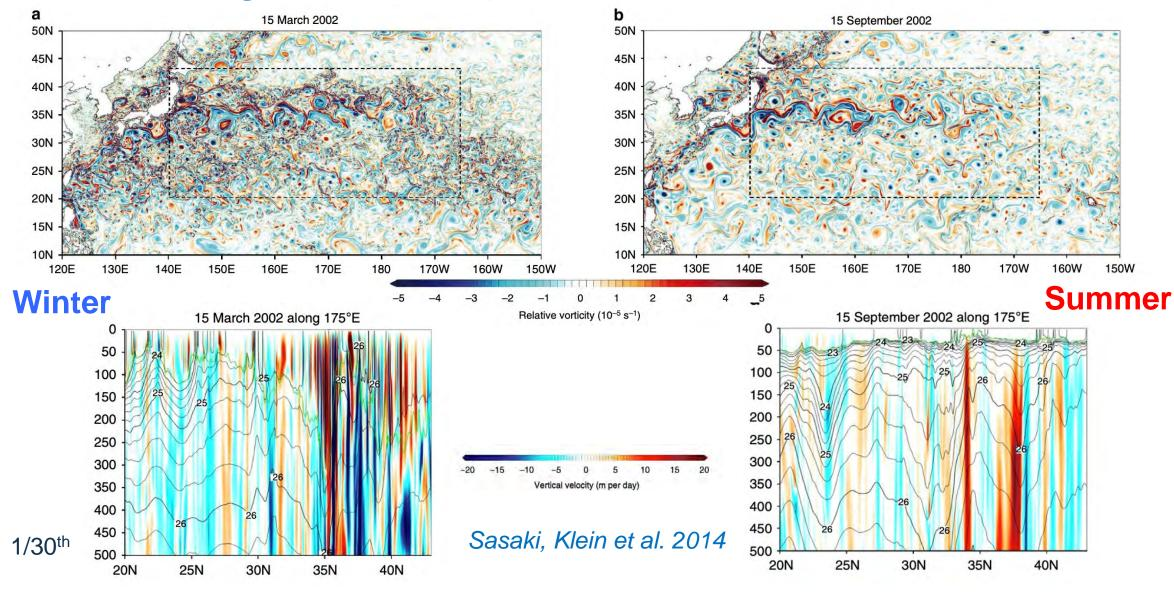
- Science drivers, societal relevance, objectives
- Key elements of technical concept
- Issues to address during Phase 0
 - Cost, cost, COST!
- What now ?
- Closing remarks

Science drivers of the SEASTAR mission

- high-resolution satellite images of sea surface temperature and ocean colour frequently show ocean fronts, swirls, vortices and filaments at horizontal scales below 10 km
 - frequently seen near mesoscale jets and eddies, in coastal seas and close to sea ice margins
 - fingerprints of strong dynamic interactions & vertical exchanges
- observations of small scale dynamics are rare
 - challenging, expensive
 - no spaceborne capability from existing or planned missions
- Numerical models predict major impact of these small scales
 on many aspects of the Earth and climate system
 - Horizontal and vertical transport of heat, freshwater, gases



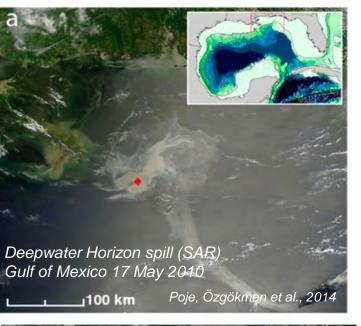
Connecting the atmosphere and the ocean interior



Impacting horizontal pathways

• Poje et al., PNAS, 2014: Deepwater Horizon spill

- 'the submesoscale-driven dispersion [is] missing in current operational circulation models and satellite altimeter-derived velocity fields'
- 'Fundamental questions concerning the structure of the velocity field at the submesoscales (100 m to tens of kilometres, hours to days) remain unresolved due to a lack of synoptic measurements at these scales.'
- Small scales change the horizontal pathways and fate of floating and suspended materials
 - In the open ocean:
 - Oil spills, plastics, marine debris, marine larvae...
 - At land-ocean interfaces:
 - Freshwater plumes, terrestrial outflows and pollution, suspended sediments...
 - At ice-ocean interfaces:
 - Sea ice melting/formation
- Urgent need for new synoptic observations of finescale surface dynamics to validate and improve dispersion, coastal and sea ice models







Aqua/MODIS Fram Strait 09 March 2016 Manucharyan & Thompson, 2017

SEASTAR Science objectives

• Primary Objectives

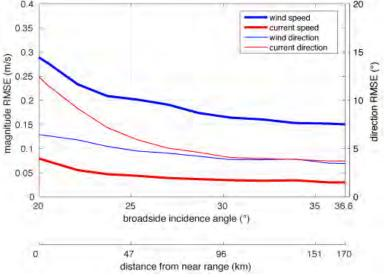
- to measure, for the first time, 2D fields of Total Surface Current Vectors and Ocean Surface Vector Winds at 1 km resolution, with high accuracy, to characterise their magnitude, spatial & regional characteristics and temporal variability on daily, seasonal to multi-annual time scales, over all coastal seas, shelf seas and Marginal ice zones.
- to deliver, for the first time, accurate high-order derivative products (e.g. vorticity, strain, divergence) to explore the relations between ocean sub-mesoscale/mesoscale circulation, air-sea fluxes and vertical exchanges.
- to investigate the relations between small-scale dynamics, air-sea interactions, vertical processes and marine productivity using synergy with high-resolution satellite data from optical, thermal and microwave sensors.
- to validate high-resolution and coupled models and support the development of new parameterisations to improve operational forecasts and reduce uncertainties in climate projections.

Key elements of EE11 SEASTAR

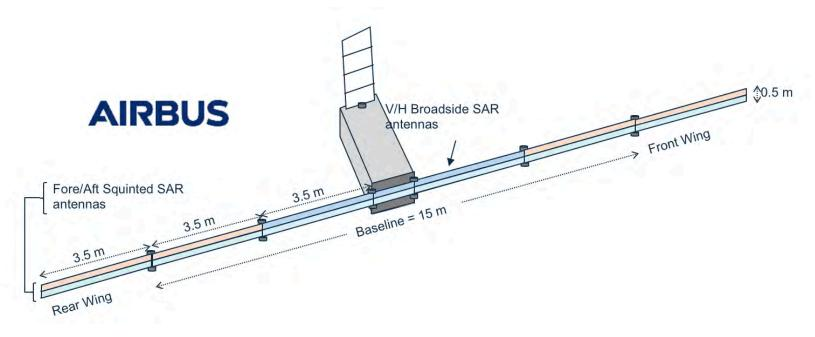
- Squinted Along-Track Interferometric SAR
 - Ku-band (active microwave)
 - Three azimuth looks (ASCAT-like)
 - Two squinted beams ± 45° from broadside (VV)
 - One broadside beam (VV & HH)
- High Science Readiness Levels
 - Airborne demonstrators & campaigns
 - Wavemill
 - OSCAR
 - L1-L2 inversion algorithm
 - to relate instrument performance
 to L2 errors & science objectives



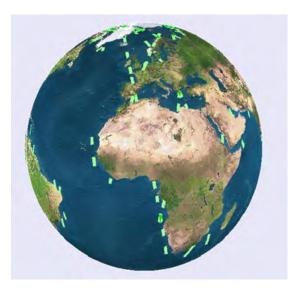




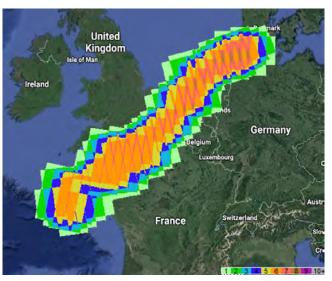
EE11 technical concept & sampling



- High TRL
- ESA main concern over:
 - Cost, cost, COST !



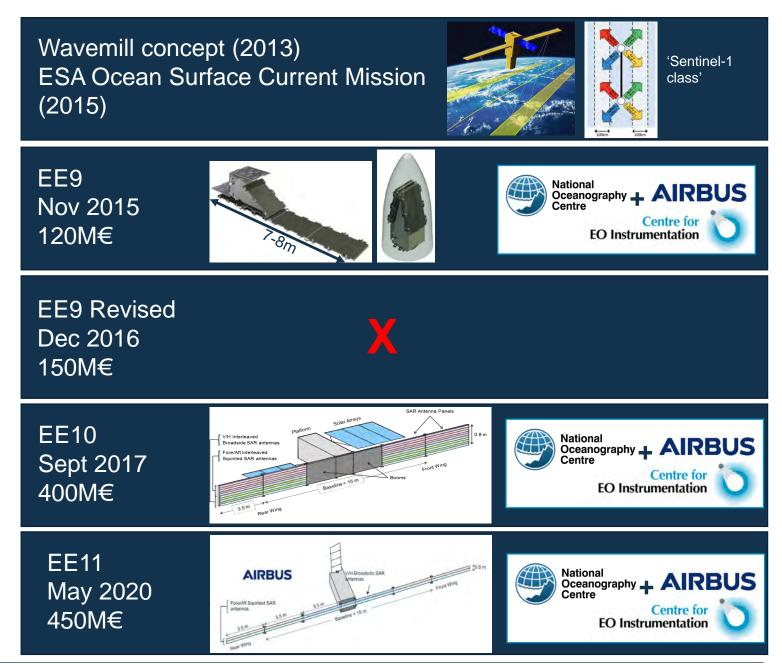
SEASTAR Fast-repeat phase (6 months) Daily coverage after 1-day



SEASTAR Systematic sampling phase Coverage after 35 days

SEASTAR costs ups-and-downs

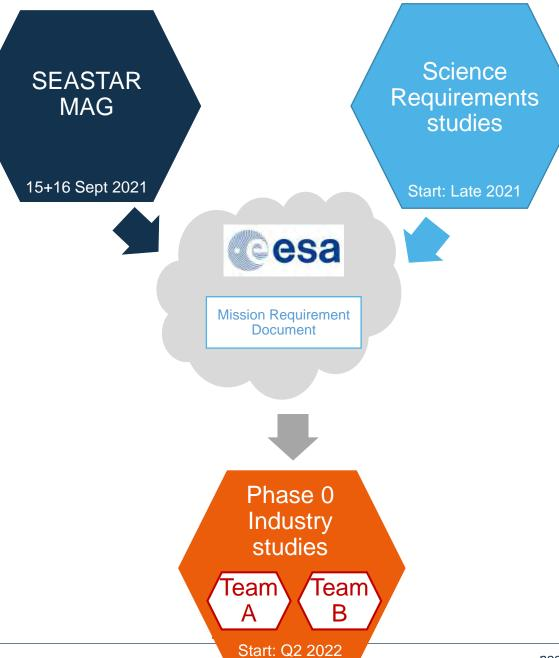
- Good grasp of cost drivers thanks to:
 - Many years experience
 - Many iterations in response to different calls & constraints
 - Long partnership between academia and industry
 - NOC + Airbus UK
 - Critical support & funding from CEOI and UK Space Agency when needed



What now ?

- SEASTAR MAG appointed
- ESA science & industry activities
 - Mission Requirement Document

Milestones to launch	
2023	End Phase 0 selection 2 of 4 go to Phase A
July 2025	End Phase A User Consultation Meeting
	1 selected
2031/2032	Launch



Closing remarks

- SEASTAR is one of four candidates selected to enter EE11 Phase 0
 - commonalities & complementarities with EE10 HARMONY
 - the only non-atmosphere mission
 - rallying behind SEASTAR across the ocean, atmosphere, coastal and sea ice communities
- ESA concerns over cost
 - SEASTAR EE11 costs result from *finely tuned trade-offs* between science and industry
 - science/industry decoupling within ESA poses a real risk that costs will balloon
 - recognition that current Earth Explorer cost envelop inhibits most innovative concepts
- A long high-risk game
 - 8 years already, 10 more years to go
 - How to sustain a team for so long, especially with current skill shortages ?
- Support and funding from CEOI and UK Space Agency has been critical





Thank you – any questions ?

