





# The Ultra Compact Air Quality Mapper (UCAM)

James Lawrence, Jasdeep Singh Anand, Roland Leigh, Dan Lobb, Ferhat Culfaz, Juan Fernandez, Mark Chang & Mike Cutter

BMA House, London 20 March 2013







## **Project Introduction**



#### The primary objective of the CEOI UCAM project:

 To investigate the feasibility of developing an ultra compact remote sensing instrument capable of enabling discrete wavelength retrievals of atmospheric nitrogen dioxide (NO<sub>2</sub>) from a space borne platform

#### The societal and economic drivers for this concept are:

- Atmospheric NO<sub>2</sub> is one of many atmospheric pollutants prevalent in the urban atmosphere at ground level owing to its production via any combustion process, particularly *internal combustion engines*, *power plants* and *central heating*
- A day-to-day correlation has been found to exist between atmospheric NO<sub>2</sub> exposure and human mortality
- Increased sensitivity to already existing respiratory conditions in humans has been associated with NO<sub>2</sub> exposure through epidemiological studies
- Statistical enquiries have determined that the total cost to the UK economy of human exposure to NO<sub>2</sub> can be up to £20 billion per year



## **Project Introduction**



#### The technical drivers for this concept are:

- The urban environment is where human NO<sub>2</sub> exposure is at its highest, yet knowledge of its concentrations at ground level are derived from very loosely constrained atmospheric models.
- Leicester is a well instrumented city compared to some, yet it only has 6 in-situ monitoring stations providing constraint to modelling activity covering approximately 100 km².
- Conventional satellite data (OMI & GOME-2) are very sparse and unable to provide much support, with only 2 or 3 overpasses over a particular city per day at fixed times, often obscured by cloud, with >14km spatial resolution and relatively poor accuracy at ground level.
- To improve understanding of ground level NO<sub>2</sub> the atmospheric models require better constraint.
- Amongst the options to achieve this improved constraint is the development of an instrument capable of retrieving atmospheric NO<sub>2</sub> using the least amount of information possible with the intention of *minimising its size and mass*.
- An ultra compact, relatively cheap and therefore mass producible purpose built instrument could be piggy backed on satellites and installed on aircraft to observe the urban environment with improved temporal and spatial resolution.



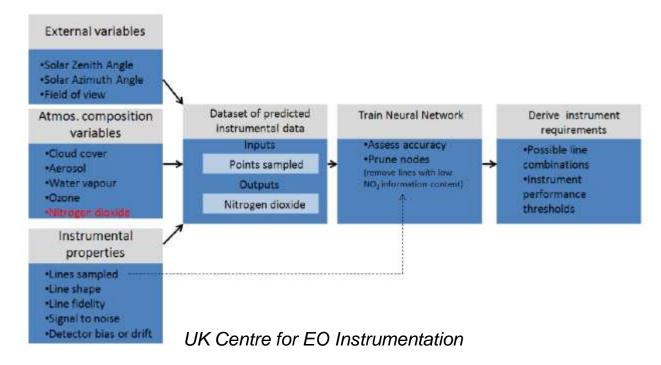
#### **UCAM ANN**



The discrete wavelength retrieval method adopted for UCAM was an artificial neural network. The arguments for using this approach are:

- 1. Very fast retrieval, enabling the possibility of a NRT operational algorithm
- 2. Can extract useful information from highly complex data if appropriately trained therefore has the potential to operate with the least amount of available data

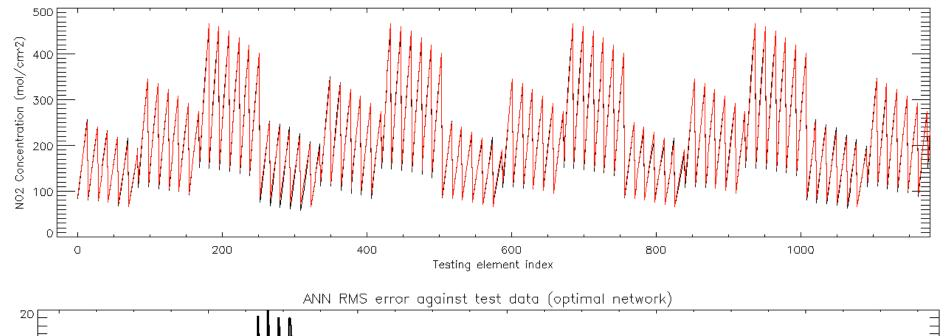
#### The UCAM ANN architecture is as follows:

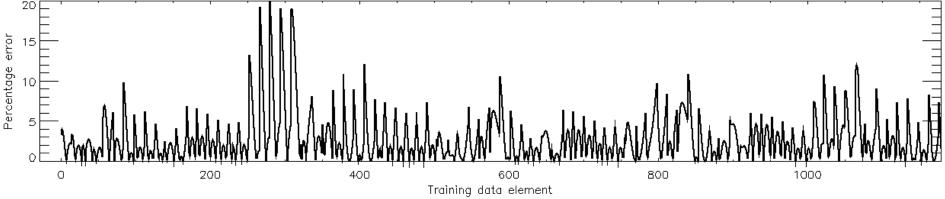




# Network development and training



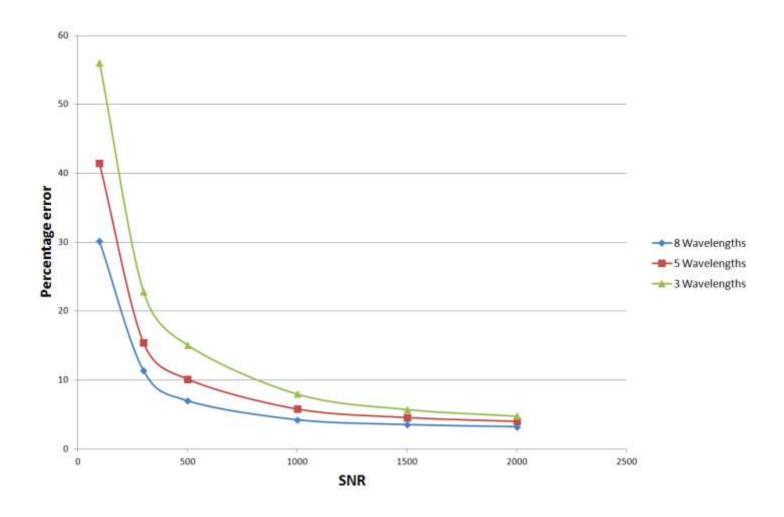






### **ANN Results**







# ANN Conclusions & Achievements



- Using a BP-MLP-ANN it has been demonstrated that discrete wavelength retrievals of NO<sub>2</sub> are possible using an ANN
- Early tests suggest fit errors of < 10% are achievable with an SNR of 500
- As a general rule more wavelengths = less noise sensitivity
- The network fit error was found to be independent of the complexity of the data set owing to the automatic network configuration optimisation algorithm employed for UCAM



# Positioning achieved



- Work was presented at the Royal Society of Chemistry at the Air Quality Monitoring Conference, December 2012.
- Work to be presented at EGU in Vienna, April 2013
- Paper in preparation Lawrence et al.
- Collaboration with SSTL, an already established working partnership further developed.
- Dialogue with Ocean Optics established for the development of a breadboard demonstrator of a terrestrial UCAM instrument – funding yet to be confirmed.



# Roadmap



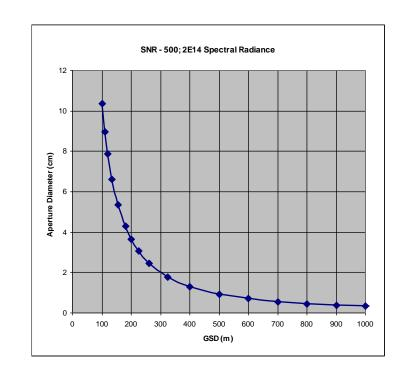
- UK capability and infrastructure created for discrete wavelength retrievals of atmospheric NO<sub>2</sub>
- Discrete wavelength retrievals through the use of ANN's can now be theoretically exploited for other gas phase species other than NO<sub>2</sub> at the University of Leicester.
- Improvement of the network training capability through a number of routes will be explored, including the use of a genetic algorithm
- A breadboard demonstrator will be built to provide an early example of a NRT terrestrial pollution monitor (possibly with Ocean Optics).



# **UCAM** instrument investigations



- Radiometric analysis
  - Target SNRs is 500 at typical Earth radiance
  - Can be achieved at 150m GSD with 20mm aperture
  - Not a severe driver
- Main problems for design:
  - ~0.2% relative accuracy between 3 to 8 spectral channels
  - Detection-system response (offset and gain) drifts
    - Prefer to use a common detector
    - Ideally common optics
    - May need in-flight calibration
  - Spatially non-uniform ground reflectance
    - severe spatial registration between channels
  - Spectrally non-uniform ground reflectance (colour)
    - may require more than 8 channels to allow "pedestal" subtraction



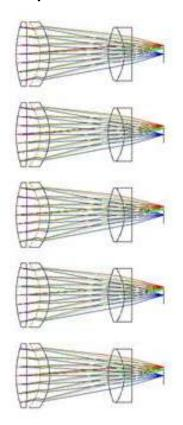


## Filter solutions

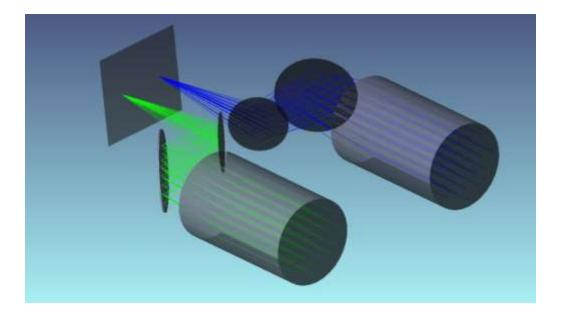


 Simplest solution separate lenses imaging onto linear arrays give maximum relativedrift problems

 Filters for 1nm bands are likely to be expensive



Imaging onto a single area-array detector reduces drift problems, but increases optics complexity





## Imaging spectrometer option



- Eventually, we may prefer an imaging spectrometer solution
- Expensive grating etc, but avoids filter costs
- Uses a common area-array detector
- Can give very good registration (spatial and spectral)
- Able to read out large numbers of wavelengths: could be useful to investigate filter options

